AREA BASED PROVISIONS	2
The Vintage	2
Preamble	
Application	2
Design Review Committee	
Development provisions	
Master plan	
Development Components	
Residential Flat Buildings and Serviced Apartments	6
Tourist recreation facilities	7
Single Residential allotments	7
Large lot residential allotments	8
Vineyard allotments	9
Special Residential Precincts	9
Mixed Uses Precincts	9
Vineyard Tourist Accommodation Precinct (Beggars Ridge)	12
Vehicular Access and Internal Road System	
Servicing	14
Public open space	14
Tree preservation	14
Buffers to Vineyards	15

Figures

Figure 1: Master Plan	5
Figure 2: Setback to land not comprising a commercial vineyard	16
Figure 3: Setback to an existing or approved commercial vineyard	16
Figure 4: Setback to an existing or approved commercial vineyard where a minimum 30m, v	egetated
buffer is provided.	16

Tables

AREA BASED PROVISIONS

The Vintage

Preamble

The Vintage is defined as an *integrated tourist development*¹. The area incorporates a mix of tourist and visitor accommodation, residential accommodation, indoor and outdoor recreation and other uses as outlined by the <u>Schedule 1 – 9 Use of certain land at Wine Country Drive, Palmers Lane and McDonalds</u> <u>Road, Rothbury</u> of the Cessnock Local Environmental Plan 2011 (CLEP).

This Vintage DCP has been updated to include the development of Beggars Ridge and the Vintage Balance Lands (Amendment 18 of the CLEP).

Application

This chapter applies to the land known as 'The Vintage' identified in Figure 1. The land is zoned SP3 Tourist under the CLEP and part of the land is subject to the Additional Permitted Use provisions outlined within Schedule 1 of the CLEP.

Design Review Committee

All development is required to be submitted to the Design Review Committee (DRC). The DRC is comprised of the following representatives:

- 1. a representative of the developer;
- 2. two members nominated from the Residential, Rural Residential, Vineyard lots and Special Residential Precincts; and
- 3. A representative of council.

The DRC reviews all applications for development to determine whether the design is consistent with the provisions of this chapter and the <u>Architectural and Landscape Guidelines</u> prior to any development application being lodged with Council. For the purposes of this chapter, Applications that have been approved by DRC are deemed to be consistent with the <u>Architectural and Landscape</u> <u>Guidelines</u>.

The DRC is also responsible for notifying adjoining landowners within the complex that the Committee is reviewing an application. Any issues raised by these property owners or interested parties should, wherever possible, be resolved by the DRC prior to any development application being lodged with Council.

Development Application must be consistent with the approval issued by DRC. Development Applications must include evidence of the approval including full details of certificates and stamped

¹ Integrated tourist development means development carried out on a single parcel of land for the purposes of major tourist facilities that include an 18-hole golf course.

plans. Any issues/objections raised by adjoining landowners within the complex, or interested parties, which cannot be resolved by the DRC, will be forwarded to Council by the Committee.

Council (as the consent authority) will notify development applications in accordance with the provisions of Council's Community Participation Plan (CPP) and will give due consideration to all submissions received when determining applications.

Development provisions

Master plan

Objective/s	Development control/s
To ensure development is carried out in	Development is to be consistent with the
accordance with the Master Plan.	Master Plan at Figure 1.
	Development and the Master Plan is consistent
To provide guidelines for each specific	with <u>Clause 7.11A Integrated tourist</u>
development component in accordance with	development at Wine Country Drive, Palmers
the approved Master Plan as follows:	Lane and McDonalds Road, Rothbury and
	Schedule 1 of the Cessnock LEP 2011 ² .
Tourist recreation facilities,	
including:	
– Golf course	
– Clubhouse	
– Chapel	
– Function centre	
 Recreation and community 	
facilities	
 Mixed use precincts including: Tourist and recreation facilities 	
 Commercial development 	
 Residential development 	
Vineyard Tourist Accommodation	
Precinct	
Tourist and visitor accommodation	
Residential precincts comprising: Single residential late	
 Single residential lots 	
 Vineyards Lots 	
 Large lot residential lots 	
 Special residential precincts 	
The proposed Greenway, Great Trail and Major Tourism (Bosnotion Nedeo	
and Major Tourism/Recreation Nodes	
that may include:	
 Recreation facilities (children's 	
play spaces	
 Food and drink premises 	

Objective/s	Development control/s
 Bicycle hire facilities 	
Areas of orchards and vines.	
To encourage tourism development that is compatible with the environment and surrounding viticultural and rural industries.	
To ensure that the subdivision pattern, site layout, and building design do not detract from the rural character of the locality.	
To allow discrete areas of the Vintage development to be appropriately managed.	Torrens subdivision of development lots may be required prior to the establishment of community title schemes.

² This clause stipulates that development consent must not be granted to any development on land to which it applies unless—

- a) the consent authority is satisfied that the development is integrated tourist development, and
- b) the total number of dwellings on the land does not exceed 1,022, and
- c) the total number of serviced apartments and hotel or motel accommodation units used for the purposes of tourist and visitor accommodation on that land does not exceed 995, and
- d) the total number of residential lots or dwellings does not exceed 822 until at least 344 serviced apartments and hotel or motel accommodation units on the land have been issued with occupation certificates, and
- e) the total gross floor area of shops on the land, not including neighbourhood shops, will not exceed 1,000 square metres.

THE VINTAGE | MASTER PLAN LAND APPLICATION AREA VINTAGE BALANCE LANDS McDONALDS ROAD VINEYARD TOURIST ACCOMMODATION PRECINCT MIXED USE PRECINCTS - Tourism, Recreation Facilities, Commercial, Residential GOLF COURSE THE GREENWAY THE GREAT TRAIL MAJOR TOURISM / RECREATION NODES ORCHARD / VINES VEGETATION SCREENING / BUFFER (20m ave width) SINGLE RESIDENTIAL ALLOTMENTS (450 sqm -1300sqm) RURAL RESIDENTIAL ALLOTMENTS (Min 4000 sqm) VINEYARD LOTS SPECIAL RESIDENTIAL (30-40dw / ha) RESORT HOTEL MINE ROAD McDONALDS PALMERS LANE ТНЕ VINTAGE 250m 0 \mathbf{O} OCTOBER 15TH 2018

Figure 1: Master Plan.

Development Components

Residential Flat Buildings and Serviced Apartments

Residential flat buildings are an additional permitted use (APU) on part of the Vintage under <u>Schedule 1 of the CLEP</u>. Residential flat buildings are assessed under the *State Environmental Planning Policy 65 (Residential Flat Buildings)* and the Apartment Design Guide.

Objective/s	Development control/s
To achieve built form that is as compatible with the surrounding landscape, while reflecting the desired aesthetics of buildings and of the streetscapes and the public spaces at The Vintage.	Development for Residential Flat Buildings and Serviced Apartments are assessed under State Environmental Planning Policy 65 (Residential Flat Buildings) and the Apartment Design Guide ³ .
To maximise amenity, safety and security for the benefit of its occupants and the wider community.	
To minimise the consumption of energy from non-renewable resources, to conserve the environment and to reduce greenhouse gas emissions.	
To contribute to the provision of a variety of dwelling types to meet population growth.	
To ensure development is consistent with Schedule 1 of the CLEP.	Residential flat buildings are limited to 14.0m in height.

³ In accordance with SEPP 65 (Design Quality of Residential Apartment Development), it does not apply to serviced apartments unless it is stated in an Environmental Planning Instrument. It is intended to amend the Cessnock Local Environmental Plan 2011 to introduce a local clause to that affect. In the meantime to SEPP and Apartment Design Guide will guide the assessment of Serviced Apartments in the Vintage.

Tourist recreation facilities

Objective/s	Development control/s
To provide guidelines for development of land	The golf course is constructed in accordance
for each specific development component in	with the Master Plan at Figure 1.
accordance with the approved Master Plan.	The clubhouse facilities shall have a distinctive
	low-scale, rural character, using materials
	consistent with to the Architectural and
	Landscape Guidelines.
	A swimming pool and tennis courts will be
	provided as recreational facilities to the country
	club.
To enhance the rural character of the overall	Landscaped open space shall be provided in
development.	accordance with the Master Plan.
To establish an integrated visual link with the	Construction of all tourist recreation facilities
residential and rural residential components of	and tourist precincts to adhere to the colour
the project.	schemes, material selections and landscaping
	as set out in the Architectural and Landscape
	Guidelines.

Single Residential allotments

Objective/s	Development control/s
To provide guidelines for development of land	Lot sizes will range between 450m ² - 1300m ² .
for each specific development component in	Lot frontages are to be between 15 - 22 metres
accordance with the approved Master Plan.	in width.
	Battle-axe lots will include a 4.0 metre wide
	access handle.
	One dwelling house will be permitted on each
	allotment.
	The dwelling house may take the form of
	multiple structures consistent with the cluster
	style construction of contemporary rural
	buildings.
	Residential flat buildings, multi dwelling
	housing, dual occupancies and other residential
	land-use typologies are prohibited in the
	residential allotment area.
	Residential allotments and dwellings are to be
	consistent with the <u>Architectural and Landscape</u>
	<u>Guidelines</u> .

Large lot residential allotments

	The large lot residential allotments are to be
T	located in accordance with the Master Plan at
a	Figure 1.
O	The minimum lot size for large lot residential
a	allotments is 4000m ² .
T	One dwelling house will be permitted on each
T	allotment.
m	The dwelling-house may take the form of
st	multiple structures consistent with the cluster
b	style construction of contemporary rural
R	buildings.
h	Residential flat buildings, multi dwelling
l	housing, dual occupancies and other residential
a	land-use typologies are prohibited in the large
re	residential allotment area.
D	Driveways are required to be setback a
m	minimum of 4.0 metres from the side property
b	boundary.
A	A 3.0 metre landscape transition zone is
A	provided along the front property boundary of
p	all lots.
a	Large lot residential allotments and dwellings
Li	are consistent with the <u>Architectural and</u>
a	<u>Landscaping plans for large lot residential</u>
Li	allotments are consistent the <u>Architectural and</u>
a	<u>Landscape Guidelines</u> .

Vineyard allotments

Objective/s	Development control/s
To provide guidelines for development of land	The vineyard allotments are to be located in
for each specific development component in	accordance with Figure 1.
accordance with the approved Master Plan.	Only one detached dwelling house will be
	permitted on each allotment.
	The dwelling-house may take the form of
	multiple structures consistent with the cluster
	style construction of contemporary rural
	buildings.
	Residential flat buildings, multi dwelling
	housing, dual occupancies and other residential
	land-use typologies are prohibited in the
	vineyard allotment precinct.
The existing vineyard is retained and impacts	The existing vineyard is to be retained and
are managed to preserve the amenity of the	managed to avoid spray drift and noise
area and the ongoing function of the vineyard.	impacts.

Special Residential Precincts

Special residential precincts are in locations suitable for higher density accommodation types. These precincts will accommodate small lot housing, villa style developments, residential flat buildings or multi-unit dwellings.

Objective/s	Development control/s
To provide guidelines for development of land	Within the Special Residential Precincts housing
for each specific development component in	typologies achieve a density of 30–40 units per
accordance with the approved Master Plan.	hectare.
	Accommodation within these precincts may be
	made up of a combination of detached
	buildings, residential flat buildings and service
	apartments comprising standard rooms, one
	and two-bedroom suites and two, three and
	four bedroom villas, providing short stay
	opportunities for a broad range of users.
	The built form and landscaping of these areas
	to be consistent with the Architectural and
	Landscape Guidelines.
	Tourist and visitor accommodation and facilities
	to adhere to colour schemes, material
	selections and landscaping that is consistent
	with the residential and large lot residential
	precincts.

Mixed Uses Precincts

There are several Mixed Use Precincts throughout the Vintage development including the resort hotel precinct. These precincts are expected to contain a mixture of tourism, recreation, commercial and residential uses.

Objective/s	Development control/s
To provide guidelines for development of land	Residential development in the Mixed Use
for each specific development component in	Precincts will achieve a minimum density of 30
accordance with the approved Master Plan.	dwellings per hectare.
	The built form should be low-scale and
	incorporate simple architectural design
	treatments consistent with the Architectural
	and Landscape Guidelines.
	A maximum of two storeys is permitted in the
	resort communities with a maximum building
	height of 8.5 metres.
	Two storey buildings must have a varied height
	and mass.
	Roof top observatories, attics and lofts are not
	permitted.
	Setbacks to development lot boundaries are
	limited to a minimum of 4.0 metres for
	buildings and 3.0 metres for verandas, pergolas
	and terraces.
To create interest to the streetscape.	Staggered building setbacks are required.
To minimise the visual impact of retaining walls	Retaining walls that are visible from outside the
from outside the precinct.	precinct shall be built within 2.0 metres of
	development lot boundaries.
To provide a soft interface between properties	A 2.0 metre landscaped transition zone is
and the golf course.	provided within the property boundary along
	the golf course frontage for all lots with direct
	golf course frontage.
	The landscape transition zone and all general
	landscaped areas must be landscaped with
	plant species specified in the Architectural and
	Landscape Guidelines.
To provide recreation facilities within each	Separate recreation facilities to be provided for
resort community.	each individual resort community.
To provide adequate car parking for the	Vehicular parking will be provided at the rate of
development.	one space for each unit that has 2 bedrooms or
	less and two spaces for every unit that has
	more than 2 bedrooms.
	Visitor parking to be provided at the rate of 1
	space for every 5 units.
To minimise the visual impact of waste	Communal garbage collection areas to be
infrastructure.	incorporated in the design of each individual
	resort community and include provisions for
To provide recycling infrastructure within the	recycling.
,,	

Objective/s	Development control/s
development.	

The following controls apply to the Resort Hotel Precinct.

To provide guidelines for development of the Resort Hotel Precinct in accordance with the approved Master Plan.The Resort Hotel Precinct is to contain the Resort Hotel Building and may also provide for general resort community accommodation.To provide short-stay opportunities for a broad range of users.The Resort Hotel Precinct shall be developed to a maximum density of 40 units per hectare. Development within Resort Hotel Precinct may include: hotel accommodation; suites; as well as serviced apartments and one, two, and three bedroom, single storey villas.To provide recreation and tourist commercial facilities for the use of the hotel's visitors.The following facilities are considered appropriate within the within Resort Hotel Precinct: reception area/s; food and drink premises; function centres; shops (tourist); and recreation facilities.The Resort Hotel Building is to provide a landmark focal point for 'The Vintage'.The Resort Hotel building to be an architecturally significant building that is compatible with its prominent location on the hill top site overlooking the golf course.The Resort Hotel Building site should be the centre of activity within 'The Vintage'.The Resort Hotel building should be constructed with a stepped design with a maximum wall height of 12 metres above the highest point of the Resort Hotel site.The Resort Hotel apartments, villas and tourist facilities should respond to the topography of the site and overall landscape vision of the golf course and other residential precincts.Buildings are to have a varied height and mass. Roof top observatories, attics and lofts are not permitted.To add interest to the streetscape.Setbacks to development lot boundaries are limited to a minimum of 4.0 m	Objective /c	Development control/c
Resort Hotel Precinct in accordance with the approved Master Plan.Resort Hotel Building and may also provide for general resort community accommodation.To provide short-stay opportunities for a broad range of users.The Resort Hotel Precinct shall be developed to a maximum density of 40 units per hectare.Development within Resort Hotel Precinct may include: hotel accommodation; suites; as well as serviced apartments and one, two, and three bedroom, single storey villas.To provide recreation and tourist commercial facilities for the use of the hotel's visitors.The following facilities are considered appropriate within the within Resort Hotel Precinct: reception area/s; food and drink premises; function centres; shops (tourist); and recreation facilities.The Resort Hotel Building is to provide a landmark focal point for 'The Vintage'.The Resort Hotel building to be an architecturally significant building that is compatible with its prominent location on the hill top site overlooking the golf course.The Resort Hotel Building site should be the centre of activity within 'The Vintage'.The Resort Hotel building should be constructed with a stepped design with a maximum wall height of 12 metres above the highest point of the Resort Hotel site.The Resort Hotel apartments, villas and tourist facilities should respond to the topography of the site and overall landscape vision of the golf course and other residential precincts.A maximum wall height of 10 metres above natural ground is permitted.To add interest to the streetscape.Setbacks to development lot boundaries are limited to a minimum of 4.0 metres for buildings and 3.0 metres for verandas, pergolas and the golf course.To provide a soft inte	Objective/s	Development control/s
approved Master Plan.general resort community accommodation.To provide short-stay opportunities for a broad range of users.The Resort Hotel Precinct shall be developed to a maximum density of 40 units per hectare. Development within Resort Hotel Precinct may include: hotel accommodation; suites; as well as serviced apartments and one, two, and three bedroom, single storey villas.To provide recreation and tourist commercial facilities for the use of the hotel's visitors.The following facilities are considered appropriate within the within Resort Hotel Precinct: reception area/s; food and drink premises; function centres; shops (tourist); and recreation facilities.The Resort Hotel Building is to provide a landmark focal point for 'The Vintage'.The Resort Hotel building to be an architecturally significant building that is compatible with its prominent location on the hill top site overlooking the golf course.The Resort Hotel apartments, villas and tourist facilities should respond to the topography of the site and overall landscape vision of the golf course and other residential precincts.A maximum wall height of 10 metres above natival ground is permitted.To add interest to the streetscape.Setbacks to development lot boundaries are limited to a minimum of 4.0 metres for buildings and 3.0 metres for verandas, pergolas and the golf course.To provide a soft interface between properties and the golf course.A 2.0 metre landscape transition zone is provide within the property boundary along		
To provide short-stay opportunities for a broad range of users.The Resort Hotel Precinct shall be developed to a maximum density of 40 units per hectare. Development within Resort Hotel Precinct may include: hotel accommodation; suites; as well as serviced apartments and one, two, and three bedroom, single storey villas.To provide recreation and tourist commercial facilities for the use of the hotel's visitors.The following facilities are considered appropriate within the within Resort Hotel Precinct: reception area/s; food and drink premises; function centres; shops (tourist); and recreation facilities.The Resort Hotel Building is to provide a landmark focal point for 'The Vintage'.The Resort Hotel building to be an architecturally significant building that is compatible with its prominent location on the hill top site overlooking the golf course.The Resort Hotel Building site should be the centre of activity within 'The Vintage'.The Resort Hotel building should be constructed with a stepped design with a maximum wall height of 12 metres above the highest point of the Resort Hotel site.The Resort Hotel apartments, villas and tourist facilities should respond to the topography of the site and overall landscape vision of the golf course and other residential precincts.A maximum of 2 habitable storeys with a maximum wall height of 10 metres above natural ground is permitted.To add interest to the streetscape.Setbacks to development lot boundaries are limited to a minimum of 4.0 metres for buildings and 3.0 metres for verandas, pergolas and the golf course.To provide a soft interface between properties and the golf course.A 2.0 metre landscape transition zone is provided within the property boundary along </td <td></td> <td></td>		
range of users.a maximum density of 40 units per hectare.Development within Resort Hotel Precinct may include: hotel accommodation; suites; as well as serviced apartments and one, two, and three bedroom, single storey villas.To provide recreation and tourist commercial facilities for the use of the hotel's visitors.The following facilities are considered appropriate within the within Resort Hotel Precinct: reception area/s; food and drink premises; function centres; shops (tourist); and recreation facilities.The Resort Hotel Building is to provide a landmark focal point for 'The Vintage'.The Resort Hotel building to be an architecturally significant building that is compatible with its prominent location on the hill top site overlooking the golf course.The Resort Hotel Building site should be the centre of activity within 'The Vintage'.The Resort Hotel building should be constructed with a stepped design with a maximum wall height of 12 metres above the highest point of the Resort Hotel site.The Resort Hotel apartments, villas and tourist facilities should respond to the topography of the site and overall landscape vision of the golf course and other residential precincts.A maximum of 2 habitable storeys with a maximum wall height of 10 metres above natural ground is permitted.To add interest to the streetscape.Setbacks to development lot boundaries are limited to a minimum of 4.0 metres for buildings and 3.0 metres for verandas, pergolas and terraces.To provide a soft interface between properties and the golf course.A.2.0 metre landscape transition zone is provided within the property boundary along		
Development within Resort Hotel Precinct may include: hotel accommodation; suites; as well as serviced apartments and one, two, and three bedroom, single storey villas.To provide recreation and tourist commercial facilities for the use of the hotel's visitors.The following facilities are considered appropriate within the within Resort Hotel Precinct: reception area/s; food and drink premises; function centres; shops (tourist); and recreation facilities.The Resort Hotel Building is to provide a landmark focal point for 'The Vintage'.The Resort Hotel building to be an architecturally significant building that is compatible with its prominent location on the hill top site overlooking the golf course.The Resort Hotel Building site should be the centre of activity within 'The Vintage'.The Resort Hotel building should be constructed with a stepped design with a maximum wall height of 12 metres above the highest point of the Resort Hotel site.The Resort Hotel apartments, villas and tourist facilities should respond to the topography of the site and overall landscape vision of the golf course and other residential precincts.A maximum of 2 habitable storeys with a maximum wall height of 10 metres above natural ground is permitted.To add interest to the streetscape.Setbacks to development lot boundaries are limited to a minimum of 4.0 metres for buildings and 3.0 metres for verandas, pergolas and terraces.To provide a soft interface between properties and the golf course.A 2.0 metre landscape transition zone is provided within the property boundary along		
include: hotel accommodation; suites; as well as serviced apartments and one, two, and three bedroom, single storey villas.To provide recreation and tourist commercial facilities for the use of the hotel's visitors.The following facilities are considered appropriate within the within Resort Hotel Precinct: reception area/s; food and drink premises; function centres; shops (tourist); and recreation facilities.The Resort Hotel Building is to provide a landmark focal point for 'The Vintage'.The Resort Hotel building to be an architecturally significant building that is compatible with its prominent location on the hill top site overlooking the golf course.The Resort Hotel Building site should be the centre of activity within 'The Vintage'.The Resort Hotel building should be constructed with a stepped design with a maximum wall height of 12 metres above the highest point of the Resort Hotel site.The Resort Hotel apartments, villas and tourist facilities should respond to the topography of the site and overall landscape vision of the golf course and other residential precincts.A maximum of 2 habitable storeys with a maximum wall height of 10 metres above natural ground is permitted.To add interest to the streetscape.Setbacks to development lot boundaries are limited to a minimum of 4.0 metres for buildings and 3.0 metres for verandas, pergolas and terraces.To provide a soft interface between properties and the golf course.A 2.0 metre landscape transition zone is provided within the property boundary along	range of users.	
as serviced apartments and one, two, and three bedroom, single storey villas.To provide recreation and tourist commercial facilities for the use of the hotel's visitors.The following facilities are considered appropriate within the within Resort Hotel Precinct: reception area/s; food and drink premises; function centres; shops (tourist); and recreation facilities.The Resort Hotel Building is to provide a landmark focal point for 'The Vintage'.The Resort Hotel building to be an architecturally significant building that is compatible with its prominent location on the hill top site overlooking the golf course.The Resort Hotel Building site should be the centre of activity within 'The Vintage'.The Resort Hotel building should be constructed with a stepped design with a maximum wall height of 12 metres above the highest point of the Resort Hotel site.The Resort Hotel apartments, villas and tourist facilities should respond to the topography of the site and overall landscape vision of the golf course and other residential precincts.A maximum of 2 habitable storeys with a maximum wall height of 10 metres above natural ground is permitted.To add interest to the streetscape.Setbacks to development lot boundaries are limited to a minimum of 4.0 metres for buildings and 3.0 metres for verandas, pergolas and terraces.To provide a soft interface between properties and the golf course.A 2.0 metre landscape transition zone is provided within the property boundary along		
bedroom, single storey villas.To provide recreation and tourist commercial facilities for the use of the hotel's visitors.The following facilities are considered appropriate within the within Resort Hotel Precinct: reception area/s; food and drink premises; function centres; shops (tourist); and recreation facilities.The Resort Hotel Building is to provide a landmark focal point for 'The Vintage'.The Resort Hotel building to be an architecturally significant building that is compatible with its prominent location on the hill top site overlooking the golf course.The Resort Hotel Building site should be the centre of activity within 'The Vintage'.The Resort Hotel building should be constructed with a stepped design with a maximum wall height of 12 metres above the highest point of the Resort Hotel site.The Resort Hotel apartments, villas and tourist facilities should respond to the topography of the site and overall landscape vision of the golf course and other residential precincts.A maximum wall height of 10 metres above natural ground is permitted.To add interest to the streetscape.Setbacks to development lot boundaries are limited to a minimum of 4.0 metres for buildings and 3.0 metres for verandas, pergolas and terraces.To provide a soft interface between properties and the golf course.A 2.0 metre landscape transition zone is provided within the property boundary along		
To provide recreation and tourist commercial facilities for the use of the hotel's visitors.The following facilities are considered appropriate within the within Resort Hotel Precinct: reception area/s; food and drink premises; function centres; shops (tourist); and recreation facilities.The Resort Hotel Building is to provide a landmark focal point for 'The Vintage'.The Resort Hotel Building to be an architecturally significant building that is compatible with its prominent location on the hill top site overlooking the golf course.The Resort Hotel Building site should be the centre of activity within 'The Vintage'.The Resort Hotel building should be constructed with a stepped design with a maximum wall height of 12 metres above the highest point of the Resort Hotel site.The Resort Hotel apartments, villas and tourist facilities should respond to the topography of the site and overall landscape vision of the golf course and other residential precincts.A maximum wall height of 10 metres above natural ground is permitted.To add interest to the streetscape.Setbacks to development lot boundaries are limited to a minimum of 4.0 metres for buildings and 3.0 metres for verandas, pergolas and terraces.To provide a soft interface between properties and the golf course.A 2.0 metre landscape transition zone is provided within the property boundary along		
facilities for the use of the hotel's visitors.appropriate within the within Resort Hotel Precinct: reception area/s; food and drink premises; function centres; shops (tourist); and recreation facilities.The Resort Hotel Building is to provide a landmark focal point for 'The Vintage'.The Resort Hotel building to be an architecturally significant building that is compatible with its prominent location on the hill top site overlooking the golf course.The Resort Hotel Building site should be the centre of activity within 'The Vintage'.The Resort Hotel building should be constructed with a stepped design with a maximum wall height of 12 metres above the highest point of the Resort Hotel site.The Resort Hotel apartments, villas and tourist facilities should respond to the topography of the site and overall landscape vision of the golf course and other residential precincts.A maximum of 2 habitable storeys with a maximum wall height of 10 metres above natural ground is permitted.To add interest to the streetscape.Setbacks to development lot boundaries are limited to a minimum of 4.0 metres for buildings and 3.0 metres for verandas, pergolas and terraces.To provide a soft interface between properties and the golf course.A 2.0 metre landscape transition zone is provided within the property boundary along	- · · · · · · · · · · · · · · · · · · ·	
Precinct: reception area/s; food and drink premises; function centres; shops (tourist); and recreation facilities.The Resort Hotel Building is to provide a landmark focal point for 'The Vintage'.The Resort Hotel building to be an architecturally significant building that is compatible with its prominent location on the hill top site overlooking the golf course.The Resort Hotel Building site should be the centre of activity within 'The Vintage'.The Resort Hotel building should be constructed with a stepped design with a maximum wall height of 12 metres above the highest point of the Resort Hotel site.The Resort Hotel apartments, villas and tourist facilities should respond to the topography of the site and overall landscape vision of the golf course and other residential precincts.A maximum of 2 habitable storeys with a maximum wall height of 10 metres above natural ground is permitted.To add interest to the streetscape.Setbacks to development lot boundaries are limited to a minimum of 4.0 metres for buildings and 3.0 metres for verandas, pergolas and terraces.To provide a soft interface between properties and the golf course.A 2.0 metre landscape transition zone is provided within the property boundary along	•	_
premises; function centres; shops (tourist); and recreation facilities.The Resort Hotel Building is to provide a landmark focal point for 'The Vintage'.The Resort Hotel building to be an architecturally significant building that is compatible with its prominent location on the hill top site overlooking the golf course.The Resort Hotel Building site should be the centre of activity within 'The Vintage'.The Resort Hotel building should be constructed with a stepped design with a maximum wall height of 12 metres above the highest point of the Resort Hotel site.The Resort Hotel apartments, villas and tourist facilities should respond to the topography of the site and overall landscape vision of the golf course and other residential precincts.A maximum of 2 habitable storeys with a maximum wall height of 10 metres above natural ground is permitted.To add interest to the streetscape.Setbacks to development lot boundaries are limited to a minimum of 4.0 metres for buildings and 3.0 metres for verandas, pergolas and terraces.To provide a soft interface between properties and the golf course.A 2.0 metre landscape transition zone is provided within the property boundary along	facilities for the use of the hotel's visitors.	
recreation facilities.The Resort Hotel Building is to provide a landmark focal point for 'The Vintage'.The Resort Hotel building to be an architecturally significant building that is compatible with its prominent location on the hill top site overlooking the golf course.The Resort Hotel Building site should be the centre of activity within 'The Vintage'.The Resort Hotel building should be constructed with a stepped design with a maximum wall height of 12 metres above the highest point of the Resort Hotel site.The Resort Hotel apartments, villas and tourist facilities should respond to the topography of the site and overall landscape vision of the golf course and other residential precincts.A maximum wall height of 10 metres above natural ground is permitted.To add interest to the streetscape.Setbacks to development lot boundaries are limited to a minimum of 4.0 metres for buildings and 3.0 metres for verandas, pergolas and terraces.To provide a soft interface between properties and the golf course.A 2.0 metre landscape transition zone is provided within the property boundary along		•
The Resort Hotel Building is to provide a landmark focal point for 'The Vintage'.The Resort Hotel building to be an architecturally significant building that is compatible with its prominent location on the hill top site overlooking the golf course.The Resort Hotel Building site should be the centre of activity within 'The Vintage'.The Resort Hotel building should be constructed with a stepped design with a maximum wall height of 12 metres above the highest point of the Resort Hotel site.The Resort Hotel apartments, villas and tourist facilities should respond to the topography of the site and overall landscape vision of the golf course and other residential precincts.A maximum wall height of 10 metres above natural ground is permitted.To add interest to the streetscape.Setbacks to development lot boundaries are limited to a minimum of 4.0 metres for buildings and 3.0 metres for verandas, pergolas and terraces.To provide a soft interface between properties and the golf course.A 2.0 metre landscape transition zone is provided within the property boundary along		
landmark focal point for 'The Vintage'.architecturally significant building that is compatible with its prominent location on the hill top site overlooking the golf course.The Resort Hotel Building site should be the centre of activity within 'The Vintage'.The Resort Hotel building should be constructed with a stepped design with a maximum wall height of 12 metres above the highest point of the Resort Hotel site.The Resort Hotel apartments, villas and tourist facilities should respond to the topography of the site and overall landscape vision of the golf course and other residential precincts.A maximum wall height of 10 metres above natural ground is permitted.To add interest to the streetscape.Setbacks to development lot boundaries are limited to a minimum of 4.0 metres for buildings and 3.0 metres for verandas, pergolas and terraces.To provide a soft interface between properties and the golf course.A 2.0 metre landscape transition zone is provided within the property boundary along		
The Resort Hotel Building site should be the centre of activity within 'The Vintage'.compatible with its prominent location on the hill top site overlooking the golf course.The Resort Hotel Building should be constructed with a stepped design with a maximum wall height of 12 metres above the highest point of the Resort Hotel site.The Resort Hotel apartments, villas and tourist facilities should respond to the topography of the site and overall landscape vision of the golf course and other residential precincts.A maximum wall height of 10 metres above natural ground is permitted.To add interest to the streetscape.Setbacks to development lot boundaries are limited to a minimum of 4.0 metres for buildings and 3.0 metres for verandas, pergolas and terraces.To provide a soft interface between properties and the golf course.A 2.0 metre landscape transition zone is provided within the property boundary along		_
The Resort Hotel Building site should be the centre of activity within 'The Vintage'.hill top site overlooking the golf course.The Resort Hotel building should be constructed with a stepped design with a maximum wall height of 12 metres above the highest point of the Resort Hotel site.The Resort Hotel apartments, villas and tourist facilities should respond to the topography of the site and overall landscape vision of the golf course and other residential precincts.A maximum of 2 habitable storeys with a maximum wall height of 10 metres above natural ground is permitted.To add interest to the streetscape.Buildings are to have a varied height and mass. Roof top observatories, attics and lofts are not permitted.To provide a soft interface between properties and the golf course.A staggered building setback is encouraged.A 2.0 metre landscape transition zone is provided within the property boundary along	landmark focal point for The Vintage'.	
centre of activity within 'The Vintage'.The Resort Hotel building should be constructed with a stepped design with a maximum wall height of 12 metres above the highest point of the Resort Hotel site.The Resort Hotel apartments, villas and tourist facilities should respond to the topography of the site and overall landscape vision of the golf course and other residential precincts.A maximum wall height of 10 metres above natural ground is permitted.To add interest to the streetscape.Setbacks to development lot boundaries are limited to a minimum of 4.0 metres for buildings and 3.0 metres for verandas, pergolas and terraces.To provide a soft interface between properties and the golf course.A 2.0 metre landscape transition zone is provided within the property boundary along	The Description of the standard standard by the	
constructed with a stepped design with a maximum wall height of 12 metres above the highest point of the Resort Hotel site.The Resort Hotel apartments, villas and tourist facilities should respond to the topography of the site and overall landscape vision of the golf course and other residential precincts.A maximum of 2 habitable storeys with a maximum wall height of 10 metres above natural ground is permitted.To add interest to the streetscape.Buildings are to have a varied height and mass. Roof top observatories, attics and lofts are not permitted.To add interest to the streetscape.Setbacks to development lot boundaries are limited to a minimum of 4.0 metres for buildings and 3.0 metres for verandas, pergolas and terraces.To provide a soft interface between properties and the golf course.A 2.0 metre landscape transition zone is provided within the property boundary along	C	
maximum wall height of 12 metres above the highest point of the Resort Hotel site.The Resort Hotel apartments, villas and tourist facilities should respond to the topography of the site and overall landscape vision of the golf course and other residential precincts.A maximum of 2 habitable storeys with a maximum wall height of 10 metres above natural ground is permitted.To add interest to the streetscape.Buildings are to have a varied height and mass. Roof top observatories, attics and lofts are not permitted.To add interest to the streetscape.Setbacks to development lot boundaries are limited to a minimum of 4.0 metres for buildings and 3.0 metres for verandas, pergolas and terraces.To provide a soft interface between properties and the golf course.A staggered building setback is encouraged.A 2.0 metre landscape transition zone is provided within the property boundary along	centre of activity within The Vintage.	_
highest point of the Resort Hotel site.The Resort Hotel apartments, villas and tourist facilities should respond to the topography of the site and overall landscape vision of the golf course and other residential precincts.A maximum wall height of 10 metres above natural ground is permitted.Buildings are to have a varied height and mass.Roof top observatories, attics and lofts are not permitted.To add interest to the streetscape.Setbacks to development lot boundaries are limited to a minimum of 4.0 metres for buildings and 3.0 metres for verandas, pergolas and terraces.To provide a soft interface between properties and the golf course.A staggered building setback is encouraged.		
The Resort Hotel apartments, villas and tourist facilities should respond to the topography of the site and overall landscape vision of the golf course and other residential precincts.A maximum of 2 habitable storeys with a maximum wall height of 10 metres above natural ground is permitted.To add interest to the streetscape.Buildings are to have a varied height and mass. Roof top observatories, attics and lofts are not permitted.To add interest to the streetscape.Setbacks to development lot boundaries are limited to a minimum of 4.0 metres for buildings and 3.0 metres for verandas, pergolas and terraces.To provide a soft interface between properties and the golf course.A staggered building setback is encouraged.A 2.0 metre landscape transition zone is provided within the property boundary along		_
facilities should respond to the topography of the site and overall landscape vision of the golf course and other residential precincts.maximum wall height of 10 metres above natural ground is permitted.Buildings are to have a varied height and mass.Buildings are to have a varied height and mass.Roof top observatories, attics and lofts are not permitted.Bethave a varied height and mass.To add interest to the streetscape.Setbacks to development lot boundaries are limited to a minimum of 4.0 metres for buildings and 3.0 metres for verandas, pergolas and terraces.To provide a soft interface between properties and the golf course.A 2.0 metre landscape transition zone is provided within the property boundary along	The Base of the data sector with the sector state	
the site and overall landscape vision of the golf course and other residential precincts.natural ground is permitted.Buildings are to have a varied height and mass.Roof top observatories, attics and lofts are not permitted.To add interest to the streetscape.Setbacks to development lot boundaries are limited to a minimum of 4.0 metres for buildings and 3.0 metres for verandas, pergolas and terraces.To provide a soft interface between properties and the golf course.A 2.0 metre landscape transition zone is provided within the property boundary along	•	
course and other residential precincts.Buildings are to have a varied height and mass.Roof top observatories, attics and lofts are not permitted.Roof top observatories, attics and lofts are not permitted.To add interest to the streetscape.Setbacks to development lot boundaries are limited to a minimum of 4.0 metres for buildings and 3.0 metres for verandas, pergolas and terraces.To provide a soft interface between properties and the golf course.A staggered building setback is encouraged.To provide a soft interface between properties and the golf course.Provided within the property boundary along		_
Roof top observatories, attics and lofts are not permitted.To add interest to the streetscape.Setbacks to development lot boundaries are limited to a minimum of 4.0 metres for buildings and 3.0 metres for verandas, pergolas and terraces.To provide a soft interface between properties and the golf course.A staggered building setback is encouraged.		
permitted.To add interest to the streetscape.Setbacks to development lot boundaries are limited to a minimum of 4.0 metres for buildings and 3.0 metres for verandas, pergolas and terraces.To provide a soft interface between properties and the golf course.A staggered building setback is encouraged.To provide a soft interface between properties and the golf course.A 2.0 metre landscape transition zone is provided within the property boundary along	course and other residential precincts.	
Imited to a minimum of 4.0 metres for buildings and 3.0 metres for verandas, pergolas and terraces.To provide a soft interface between properties and the golf course.A staggered building setback is encouraged.To provide a soft interface between properties and the golf course.A 2.0 metre landscape transition zone is provided within the property boundary along		-
buildings and 3.0 metres for verandas, pergolas and terraces.To provide a soft interface between properties and the golf course.A staggered building setback is encouraged.Provided within the property boundary along	To add interest to the streetscape.	Setbacks to development lot boundaries are
and terraces. A staggered building setback is encouraged. To provide a soft interface between properties and the golf course. A 2.0 metre landscape transition zone is provided within the property boundary along		limited to a minimum of 4.0 metres for
A staggered building setback is encouraged.To provide a soft interface between properties and the golf course.A 2.0 metre landscape transition zone is provided within the property boundary along		buildings and 3.0 metres for verandas, pergolas
To provide a soft interface between properties and the golf course.A 2.0 metre landscape transition zone is provided within the property boundary along		and terraces.
and the golf course. provided within the property boundary along		A staggered building setback is encouraged.
	To provide a soft interface between properties	A 2.0 metre landscape transition zone is
the golf course frontage of all developments	and the golf course.	provided within the property boundary along
		the golf course frontage of all developments
and lots with direct golf course frontage.		and lots with direct golf course frontage.
This buffer and all general landscaped areas		This buffer and all general landscaped areas
must be landscaped with plant species		must be landscaped with plant species
specified in the Architectural and Landscape		specified in the Architectural and Landscape
<u>Guidelines</u> .		<u>Guidelines</u> .

Objective/s	Development control/s
To provide adequate car parking for the	Parking for the Resort Hotel and for ancillary
development.	tourist related facilities shall be provided in
	accordance with the Cessnock Development
	Control Plan: Parking and Access provisions.
To minimise the visual impact of parking from	Parking shall be screened from perimeter
the street.	access roads by either built form or landscaping
	consistent with Architectural and Landscape
	<u>Guidelines</u> .

Vineyard Tourist Accommodation Precinct (Beggars Ridge)

This site is on the corner of McDonalds and Coulson Roads and is anticipated to be a tourist accommodation precinct. All of the existing vineyards and homestead will be retained.

Objective/s	Development control/s
To provide guidelines for development of land	No residential development is permitted in the
for each specific development component in	Vineyard Tourist Accommodation Precinct.
accordance with the approved Master Plan.	The built form and landscaping of these areas is
	to be consistent with the Architectural and
	Landscape Guidelines.
	Tourist and visitor accommodation and facilities
	to adhere to colour schemes, material
	selections and landscaping that is consistent
	with the residential and large lot residential
	precincts.

Vehicular Access and Internal Road System

Objective/s	Development control/s
To provide acceptable levels of access, safety	Access to the development will be at the
and convenience for all street users while	locations shown on the Master Plan at Figure 1
ensuring compatibility within the Vineyard	or as may be approved by Council in
District context.	consultation with the Transport for NSW.
	Transport for NSW and Council will determine
	the access to Wine Country Drive.
	The relevant standards for road widths and
	access to McDonalds Road to be in accordance
	with Council's 'Engineering Requirements for
	Developments'. Such road widths and design
	standards shall be determined in conjunction
	with Council at the engineering design stage.
	Public roads shall be constructed road
	pavements, with variable width footpaths and
	landscaped buffer zones.

Objective/s	Development control/s
objective/s	Public roads shall be maintained as follows:
	 constructed road pavement from rear of kerb to rear of kerb and associated stormwater drainage (up to the point of discharge to an approved outlet point) shall be maintained by Council; all other land within the road reserve comprising variable width footpaths and landscape buffers (within the road reserve and adjoining private lots) are to be maintained by either the Golf Club Proprietor or the Community Association for the scheme in which that road is located; maintenance of the footpath areas / landscape buffer zones shall be undertaken in a manner and at a frequency satisfactory to Council; either the Golf Club Proprietor or the Community Association for the scheme in which drainage lines are located shall maintain all stormwater drainage lines with the exception of those stormwater drainage lines referred to in a) above.
	Construction of the 200 key hotel on the hilltop
	will trigger the requirement for the construction of the second entry to The Vintage
	in accordance with the Master Plan at Figure 1.

Servicing

Objective/s	Development control/s
To ensure the provision of adequate infrastructure to 'The Vintage' complex.	A reticulated water supply (including a fire- fighting capacity) and sewerage service shall be provided to all residential lots within the complex to the requirements of the Hunter Water Corporation.
	Electrical and all telecommunication utilities are to be provided to each allotment, by way of underground conduits. Provision shall be made for gas supply.

Public open space

Objective/s	Development control/s
To ensure the provision of adequate public	Public open space is provided in accordance
open space to service the needs of tourists and	with the Master Plan at Figure 1.
residents.	Public open space ⁴ on the Vintage Balance
	Lands is to be augmented with:
	 An under 5's playground with appropriate play equipment A gymnasium A 25m (minimum) swimming pool.
	The 'Great Trail' will provide a multipurpose
	pathway for cyclists and pedestrians and
	incorporate various tourism and recreation nodes.
	The Greenway will provide a landscaped
	corridor that incorporates the 'Great Trail'.
Public open space and facilities are accessible	Cycleways and pathways will be designed to
and meet Australian Standards.	Australian Standards AS1428 - Design for access
	and mobility.

Tree preservation

Objective/s	Development control/s
To maintain existing, native trees that exist on	Mature native trees as possible through careful
the site.	subdivision and building design.
	Every application for development is to be

⁴ These facilities will be provided for residents of the Vintage.

accompanied by a plan accurately describing
the location and type of all existing mature
trees and indicating those trees for which
approval is sought for removal.

Buffers to Vineyards

Objective/s	Development control/s
To minimise impact on development from	New public place developments and dwelling-
aerial spraying.	houses are to be setback a minimum of 50
	metres from a property boundary where no
To minimise the impact on surrounding	existing or approved commercial vineyards are
viticultural/agricultural uses from the	adjoining or on adjacent land (Figure 2).
development.	Where development adjoins or is adjacent to
	an existing or approved commercial vineyard, a
To ensure development is appropriately sited	minimum separation distance of 100 metres is
having regard to the location of neighbouring	provided (Figure 3).
commercial vineyards	New public place developments and
	dwelling-houses which incorporate a
To reduce the potential for impacts associated	minimum 30m vegetated chemical spray
with chemical spray drift from both the ground	barrier are to have a minimum separation
and aerial application of chemicals.	distance of 80 metres from an existing or
	approved commercial vineyard on adjoining
To incorporate the use of vegetation to capture	or adjacent land (Figure 4).
chemical spray drift and reduce the required	A vegetated chemical spray drift buffer and any
separation distance between commercial	associated fencing must be established prior to
vineyards and specified developments.	occupation of the premises.
	A detailed landscaping plan for vegetated
	buffers indicating the extent of the buffer area,
	the location and spacing of trees and shrubs
	and a list of tree and shrub species will be
	required.
	The vegetated buffer is to:
	 contain random plantings of a variety
	of tree and shrub species of differing
	growth habits, at spacings of 4.0 to 5.0
	metres;
	 include species which have long, thin
	and rough foliage which facilitates the
	more efficient capture of spray
	droplets (Table 1); and
	provide a permeable barrier which
	allows air to pass through the buffer
	(at least 50% of the buffer should be
	open space).

Objective/s	Development control/s
	The landscaping plan shall also contain details demonstrating how the buffer is to be
	maintained.
	Where development is separated from vacant
	land by a public road the width of the road
	reserve can be included in the calculation of the
	setback.

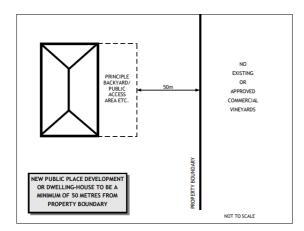


Figure 2: Setback to land not comprising a commercial vineyard.

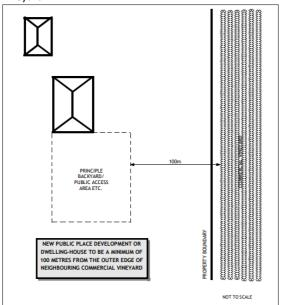


Figure 3: Setback to an existing or approved commercial vineyard.

Vegetated buffer species list

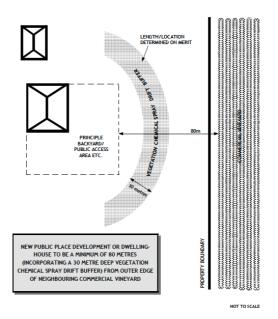


Figure 4: Setback to an existing or approved commercial vineyard where a minimum 30m, vegetated buffer is provided.

Broadleaved Hickory	Silver Stemmed Wattle-	River Oak	Lemon Scented Tea Tree-
Acacia falciformis	Acacia parvipinnula	Casuarina Cunninghamiana	Leptospermum Petersonii
Fern Leaf Wattle	Black Oak	Swamp Oak	Paperbark Tea Tree
Acacia filicifolia	Allocasuarina littoralis	Casuarina glauca	Leptospermum Petersonii
Fringed Wattle	Forest Oak	Tuckeroo	Broad Leaved Paperbark-
Acacia fimbriata	Allocasuarina torulosa	Cupaniopsis Anarcardioides	Melaleuca quinquenervia
Sydney Golden Wattle	Honeysuckle	Hop Bush	Prickly Leaved Paperbark-
Acacia longifolia	Banksia integrifolia	Dodonaea triquetra	Melaleuca styphelioides
Blackwood	White Bottlebrush	Red Bloodwood	Sticky Daisy Bush
Acacia melanoxylon	Callistemon salignus	Eucalyptus gummifera	Olearia eliptica
Parramatta Green Wattle	White Cyprus	Willow Leaf Hakea	
Acacia parramattensis	Callitris columellaris	Hakea salicifolia	